TOPIC 4 CLIMATES OF THE WORLD



Full name:

Date:

Class:

School:

Teacher:

Contents:

- 1.- Climate graph
- 2.- Hot climates.
 - 2.1 Equatorial climate.
 - 2.2 Tropical climate.
 - 2.3 Desert climate.
- 3.- Mild climates.
 - 3.1 Oceanic or Atlantic climate.
 - 3.2 Continental climate.
 - 3.3 Mediterranean climate.
- 4.- Cold climate.
 - 4.1 Polar climate
 - 4.2 High mountainous climate

VOCABULARY

A

B

- bears:

-Between: entre

-Below: por debajo de

C

Can: poder

D

-deer

-Dry: seco/a

E

F

-forest: bosque

G

-Grassland:hierba

-Goat:cabra

н

-heavy: abundante

-high: alto/a

-(The) highest: las más

altas.

-holm oaks: encinas

-hot: caluroso/a

-humid: húmedo

Ĺ

J

K

ī

-Landscape: paisaje

-Liche: liche

-like: como

-Located in: situado en

-(The) lowest: las más

bajas

M

-mild: suave

-moss:musgo

N

O

- oaks: robles

-occur: suceder

-only: solamente

P

-penguin: pingüino

-Population: población

R

-Rainfall: precipitación

-rainy: lluvioso

-rainforest: selva, jungle

-reptile: reptil

-river: río

-rocky: rocoso

S

-sandy: arenoso

-savannah: sabana

- scrubland:matorral

-seals: focas

-season: estación

-snake: serpiente.

Т

- Taiga: bosque climas fríos

-that: que

-there is: hay (singular)

-there are: hay (plural)

-tundra: tundra

U

-unpopulated: despoblados

-usually: normalmente

V

-valley: valle

-very: muy

W

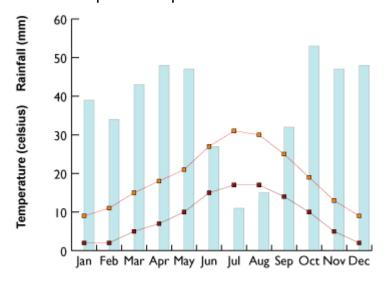
-wet: húmedo

-while: mientras que

-wolves: lobos

1.- THE CLIMATE GRAPH.

We use climate graphs to represent the annual variation of temperature and rainfall at a particular place.



average daily temperature (max) average daily temperature (min) This climate graph shows the annual evolution of temperature and rainfall in Madrid.

We can see that most rainfall occurs in Autumn and Spring.

Winter is cold **while** summer is hot. The highest temperatures occur in July and August **while** the lowest temperatures occur in December, January and February.

The climate graph indicates that Madrid has got a continental climate.

2.- HOT CLIMATES

Hot climates are located between the Tropics of Cancer and Capricorn. Temperatures are usually very high. There are three subtypes: the **equatorial** climate, the **tropical** Climate and the **desert** climate.

2.1 The equatorial climate.

rainfall

The equatorial climate is hot and humid. It has got abundant precipitation.

Vegetation includes dense rainforests or jungles.

Fauna includes monkeys, snakes and insects.

Human population is low.



2.2 The tropical climate

The equatorial climate has got a dry season and a rainy season. Tropical areas are hot and wet.

Vegetation includes the tropical savannah.

Fauna includes animals like giraffes and zebras.

Human population occurs in valleys and rivers




2.3 The desert climate

The desert climate has got hot temperatures and little precipitation. Deserts areas are dry Some desserts are sandy. Others are rocky.

Vegetation is scarce. There are only some plants around oases.

Fauna includes animals like reptiles, camels, insects and birds.

Human population is really low. Deserts are usually unpopulated



3.- MILD CLIMATES

Mild climates are located between the tropics and the polar circles. They are four seasons: spring, summer, autumn and winter.

3.1 Oceanic or Atlantic climate

Oceanic or Atlantic climate has got mild temperatures and heavy rainfall (abundant precipitation). It is cool in winter and mild in summer.

Vegetation includes fields and forests of oaks.

Fauna includes deer, bears, wolves, insects and birds.

Human population is high.



3.2 Continental climate

This climate has got cold and snowy <u>winters</u> and warm and stormy <u>summers</u>. Precipitation is irregular

Vegetation includes Taiga, a forest of coniferous trees.

Fauna includes deer and bears.

Human population is very dense.



This climate has got mild and wet winters. Summers are hot and dry. Most rainfall occurs in spring and autumn.

Vegetation includes Holm oaks and scrubland.

Fauna includes animals like reptiles and birds.

Human population is very dense. People live on agriculture and fishing.



Cold climates are located above the polar circles and in high mountains.

4.1 Polar climate

The Poles have got very low temperatures, usually below 0°C. Summer doesn't exist. It rarely rains. Flora includes tundra while fauna includes seals and penguins. Human population is low.

4.2 High mountainous climate.

High mountains have got cold temperatures. Precipitation is in the form of rain and snow. Flora includes moss, liche forests, grassland while fauna includes goats and birds. Human population is low.











Activity 1. Read again the unit and help me complete the chart.

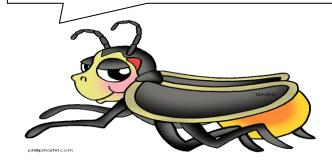
CLIMATES OF THE WORLD

COLD CLIMATE

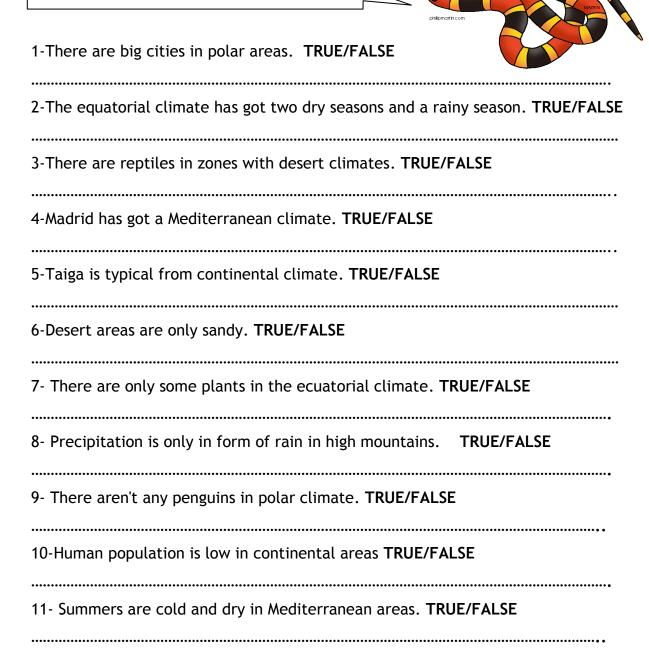
desert climate


d	e	e	r	0	i	1	S	٧	a
g	_	С	i	_	t	У	t	ъ	۵
s	s	_	a	Ь	ï	n	С	f	Ŋ
z	Ъ	I	-	e	s	С	e	g	h
m	n	r	a	α	ï	f	S	p	σ
1	у	a	i	r	f	e	n	_	Ŋ
С	k	f	У	Ь	I	I	:-	f	+
×	e	e	Ь	w	0	_	f	t	U
W	h	n	f	h	s	e	С	g	_
r	e	p	t	i	1	e	s	V	0

Activity 2. Find animals that live in warm or mild climates



Activity 3. Are these statements TRUE or FALSE. Correct the false ones.







How many climates are there in Andalusia? What are their names?
 Mention the regions affected by the Mediterranean climate?
 How many climates has Catalonia got? What are their names?
 Describe the temperatures, fauna and vegetation in the Balearic islands?
 Galicia, Asturias, Cantabria and part of the Basque Country have got the same climate. What is its name? Describe the typical temperatures, fauna and vegetation of this area.
 Mention the regions affected by the continental climate. Mention its principal

characteristics.